









View of new slump section at north end of gravel berm due to June 2005 flooding. Width is about $13\ m.$









Ditch spoil pile placed at crest of slope




Backslope Erosion


















Observed cracking in pavement